HOTEL MANNHEIM GROUP 6810 MANNHEIM ROAD ROSEMONT, IL

November 11, 2020

PETITION OF VARIANCE

Per the MWRD Watershed Management Ordinance Article 11 Section 1101.3

JAN 21 2021 Metropolitan Water Reclamation District of Greater Chicago

Clerk of the District

"Every Variance petition shall contain the following information, including, but not limited to:"

A. The co-permittee's notarized signature on the petition

Co-Permittee: Hotel Mannheim Group 6810 Mannheim Road Rosemont, IL 60018 Carmen Rossi—Attorney/ Representative

I hereby consent to the filing of this petition for variance from the provisions of the Metropolitan Water Reclamation District of Greater Chicago, Watershed Management Ordinance as indicated below.

Dated this 12 day of NILLEMBER 2020

Carmen Rossi Attorney/Representative Expansion Project

Subscribed and sworn to me this 12th day of November 2020 OFFICIAL SEAL JOSEPH A ZAGORSKI

JOSEPH A ZAGORSKI IOTARY PUBLIC - STATE OF ILLINOIS MY COMMISSION EXPIRES: 02/13/22

B. A letter of no objection to the variance request from the Permittee

See attached

C. The names and addresses of all professional consultants advising the Co-Permittee regarding the petition:

Brett Duffy-SPACECO, Inc. John Li, Eric Chang—Hotel Mannheim Group Daniel Lunch, Mark Wrzeszcz—CBBEL Matt Murphy, Joe Lewis—SPACECO, Inc. D. The address(es), plat of survey and legal description of the Site.

Addresses: 6810 Mannheim Road Rosemont, IL 60018

E. Nuisances, fraud or victimization of the public, or;

No Nuisances, fraud or victimization of the public will result from approval of this Variance.

Attachments:

- 1. Letter of No Objection (Village of Rosemont-Permittee)
- 2. Plat of Survey
- 3. List of Properties Within 250' of the Site
- 4. Notice of Petition (copy) to be mailed by Co-Permittee to property owners
- 5. Notice of Petition to be placed (by Co-Permittee) in a Cook Country newspaper with a general circulation in the vicinity of the Site.

#1: The names and address(es) of all Owner of Record within two hundred and fifty feet (250 ft.) of this site.

Please see attached

#2: The specific feature(s) of the proposed Development that requires Variance.

This letter is to serve its purpose of recognition regarding the variance being sought with the Metropolitan Water Reclamation District of Greater Chicago. The owner of record for this site is Chicago Mannheim Chicago, LLC. The contractor of record is Aberdeen Construction Co.Inc. For the variance sought at 6810 Mannheim Road, the scope of work surrounding the overall project seeks relief from the .5-acre trigger of drainage because the disruption in this case is a reduction of use and thus not necessary for applied purposes of requiring such additional drainage. The work on the north side of the existing building will be just resurfacing the parking lot whereby the pitch is corrected. This will result in having all the water drains away from the building with installation of two (2) new awnings to cover up the entrances of the hotels. The work on the south side will consist of demolition of the small addition that was previously an indoor pool. The pool will be removed entirely and replaced into a flat surface area.

The village of Rosemont does not have any objections to this variance.

#3: The specific provision(s) of this Ordinance from which a Variance is being requested and the precise variation being sought.

The total contiguous ownership is 8.39 acres, and the proposed development will disturb approximately 2.0 acres. The proposed development will include demolition of two existing buildings, hotel pool and patio area. The redevelopment of the site will include reconfiguring of the parking lot with associated storm sewer improvements and two new porte-cochere entry ways for the hotel facility. New development area has a footprint of 2.0 acres.

There will be no new and no additional plumbing capacities added to the site and thus no disruption to the current drainage schematic.

*** CONTINUED ON PAGE TWO PAGE ***

#4: A detailed statement of the characteristics of the Development that prevent it from complying with this ordinance.

Interior renovation of the hotel with limited budget.

#5: A detailed statement of the minimum variance of the provisions of this Ordinance that would be necessary to permit the proposed construction or development.

The minimum would be 2.0 acres disturbed versus .05 that is already allowed.

#6: A detailed statement describing how the requested Variance satisfies each of the criterion provided in Section 1103.1 of this Ordinance.

Granting the variance shall not alter the essential character of the area involved, including existing stream uses.

Failure to grant the variance would create an exceptional hardship on the Co-Permittee; economic hardship of the Co-Permittee alone shall not constitute exceptional hardship.

The relief requested is the minimum necessary and there are no means other that the requested variance by which the alleged hardship can be avoided and remedied to a degree sufficient to permit the reasonable continuation of Development.

Section 1301.1

A: The district may grant a variance when it is consistent with the general purpose and intent of this Ordinance and when the development meets the requirements as specified on 8501.1 of this ordinance and all of the following conditions:

A: Granting the Variance shall not alter the essential character of the area involved, including existing stream uses.

B: Failure to grant Variance would create an exceptional hardship on the Co-Permittee; economic hardship of the Co-Permittee alone shall not constitute exceptional hardship.

C: The relief requested is the minimum necessary and there are no means other than the requested Variance by which the alleged hardship can be avoided and remedied to a degree sufficient to permit the reasonable continuation of Development

D: The Co-Permittees circumstances are unique and do not represent a general condition or problem.

E: Granting Variance shall not result in any of the following:

- 1. Increase in the regulatory flood plain elevation, unless a CLOMR is issued by FEMA;
- 2. Additional threats to public safety.
- 3. Extraordinary public expense.
- 4. Nuisances, fraud, victimization of the public or.
- 5. Conflict with existing laws.
- 6. Nuisances, fraud, or victimization of the public, or.

Respectfully Submitted,

Carmen Rossi

Chicago Lake Law



VILLAGE OF ROSEMONT

February 14, 2020

To Whom It May Concern

Subject: Development at 6810 N. Mannheim Road, Rosemont, IL 60018

The Village of Rosemont has reviewed the attached Disturbed Area exhibit. The proposed area of development is not located within a Special Flood Hazard Area (SFHA) per Federal Emergency Management Agency (FEMA) Flood Insurance Rate Map (FIRM) Panel Number 17031C0219J. Since the project is not located within a SFHA, there are no compliance issues with the local National Flood Insurance Program (NFIP). If the Metropolitan Water Reclamation of Greater Chicago (MWRDGC) deems it appropriate to grant a variance with respect to the drainage requirements of the Watershed Management Ordinance of Cook County for the proposed development, the Village of Rosemont does not object.

If you have any questions, please feel free to contact me.

Sincerely Bradley A. Stephens

Mayor



Dan Lynch – CBBEL

9501 West Devon Ave. Rosemont, IL 60018

Phone 847-825-4404 Fax 847-696-2717

N:\ROSEMONT\14010\Admin\L1 021420 Docx

The Village of Rosemont offer an opinion of No Objection to the proposed Variance to remove the drainage requirement at the development site at 6810 Manheim Road. The Village understands the purpose of the Watershed Management Ordinance is to provide guidelines and structure for the betterment of the community and environment. It is our understanding that this proposed Variance will not alter the character of the area involved, nor alter the existing stream uses.

The Village recognizes the necessary Runoff Requirement steps a developer must go through when their Open Space development is greater or equal to 0.5 acre. Although this development does exceed that threshold, we believe the circumstance makes this case unique.

Article 501 (A-C) off the WMO, states that, "A Development shall not:

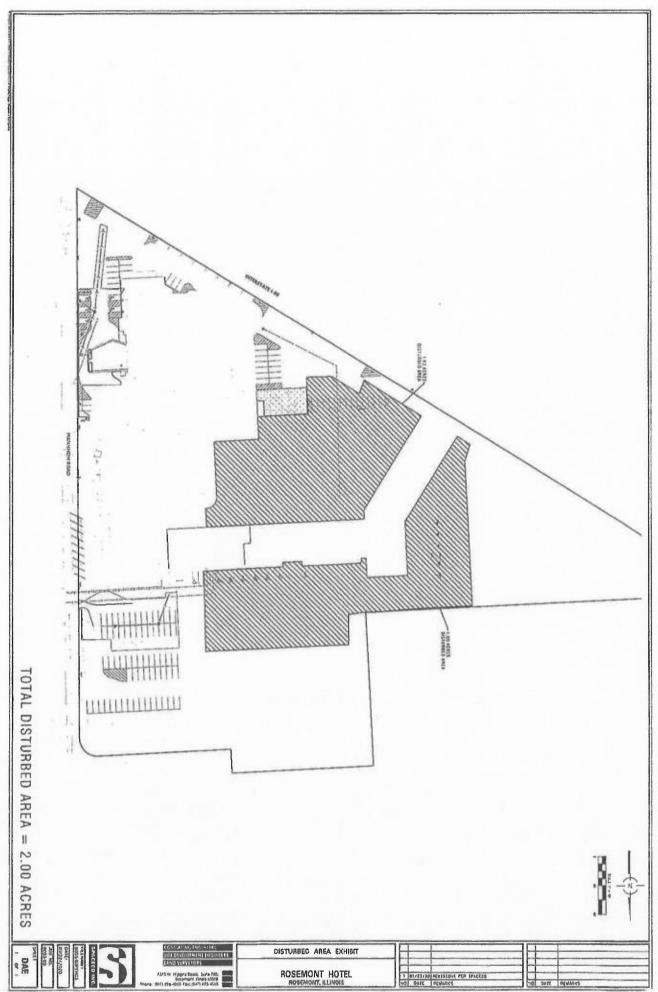
- A. Increase flood elevations or decrease flood conveyance capacity upstream or downstream of the property holding.
- B. Pose any increase in flood velocity or impairment of the hydrologic and hydraulic functions of streams and floodplains unless water resource benefit is realized;
- C. Unreasonably or unnecessarily degrade surface or ground-water quality. "

We took these three requirements into consideration when coming to our decision. This development does meet these requirements and the Village will work hand in hand with MWRD to make sure the Developer holds firm to these requirements. For the Variance sought at 6810 Mannheim, the scope of work surrounding the overall project seeks relief from the .5 acre trigger of drainage because the disruption in this case is a reduction of use and thus not necessary for applied purposes of requiring such additional drainage. The work on the north side of the existing building will be just resurfacing the parking lot whereby the pitch is corrected. This will result in having all the water drains away from the building with installation of two new awnings to cover up the entrances of the hotels. The work on the south side will consist of demolition of the small addition that was previously an indoor pool. This pool will be removed entirely and replaced into a flat surface area.

The Village is committed to providing the best opportunities for our residents, visitors, and business'. We firmly believe that this development scheme is positive for our community and support the Developer Chicago Mannheim Chicago, LLC in their efforts to renovate a hotel development. After weighing all the alternative options and circumstances of the project we offer an opinion of No Objection to the proposed Variance.

Sincerely,

The Village of Rosemont



ATTACHMENT 3

List of Property Owners Within 250' of the Site 09-32-203-005-0000 HOTEL MANNHEIM CHGO LL 6810 MANNHEIM RD ROSEMONT, IL 60018

09-32-206-012-0000 EXEMPT

09-32-206-016-0000 EXEMPT

09-32-207-025-0000 EXEMPT

09-32-207-028-0000 PEACOCK OIL CO 115 GAYLORD ST ELK GROVE VL, IL 60007

09-32-207-040-0000 EXEMPT

09-32-211-006-0000 EXEMPT

09-32-212-001-0000 EXEMPT

09-32-212-004-0000 EXEMPT

09-32-401-019-0000 ROSEMONT O'HARE HOTEL 333 NORTH DESPLAINES S CHICAGO, IL 60661 09-32-205-014-0000 EXEMPT

09-32-206-013-0000 EXEMPT

09-32-206-017-0000 TAXPAYER OF 6810 MANNHEIM RD ROSEMONT, IL 60018

09-32-207-026-0000 EXEMPT

09-32-207-038-0000 EXEMPT

09-32-211-004-0000 EXEMPT

09-32-211-007-0000 EXEMPT

09-32-212-002-0000 EXEMPT

09-32-212-015-0000 TAXPAYER OF 6810 MANNHEIM ROAD ROSEMONT, IL 60018

09-33-108-008-0000 JOHN IMREIBE 2711 MANNHEIM RD DES PLAINES, IL 60018 09-32-206-007-0000 EXEMPT

09-32-206-014-0000 EXEMPT

09-32-207-005-0000 EXEMPT

09-32-207-027-0000 EXEMPT

09-32-207-039-0000 EXEMPT

09-32-211-005-0000 EXEMPT

09-32-211-009-0000 DEVELOPMENT RESOURCES 333 N DESPLAINES ST CHICAGO, IL 60661

09-32-212-003-0000 EXEMPT

09-32-401-018-0000 ROSEMONT O'HARE HOTEL 333 NORTH DESPLAINES S CHICAGO, IL 60661

09-33-108-009-0000 JOHN IMREIBE 2711 MANNHEIM RD DES PLAINES, IL 60018 09-33-108-010-0000 JOHN IMREIBE 2711 MANNHEIM RD DES PLAINES, IL 60018

09-33-108-013-0000 CAFE LA CAVE 2777 S MANHEIM RD DES PLAINES, IL 60018

09-33-108-023-0000 CAFE LA CAVE RE JS GAR 2777 S MANNHEIM RD DES PLAINES, IL 60018

09-33-109-063-0000 ARUCH POONSAPAYA 1666 FARWELL AVE DES PLAINES, IL 60018

09-33-300-002-0000 NCB DEVELOPMENT XXVIII 6111 N RIVER RD #4 ROSEMONT, IL 60018

09-33-300-005-0000 NCB DEVELOPMENT XXVIII 6111 N RIVER RD #4 ROSEMONT, IL 60018

09-33-300-008-0000 NCB DEVELOPMENT XXVIII 6111 N RIVER RD #4 ROSEMONT, IL 60018

09-33-301-011-0000 EXEMPT

09-33-301-013-0000 EXEMPT

09-33-305-027-0000 EXEMPT 09-33-108-011-0000 JOHN IMREIBE 2711 MANNHEIM RD DES PLAINES, IL 60018

09-33-108-014-0000 CAFE LA CAVE 2777 S MANHEIM RD DES PLAINES, IL 60018

09-33-108-024-0000 2655 AC LLC 15941 S HARLEM AVE 108 TINLEY PARK, IL 60477

09-33-110-034-0000 CTLTC 8002381617 1665 FARWELL AVE DES PLAINES, IL 60018

09-33-300-003-0000 NCB DEVELOPMENT XXVIII 6111 N RIVER RD #4 ROSEMONT, IL 60018

09-33-300-006-0000 NCB DEVELOPMENT XXVIII 6111 N RIVER RD #4 ROSEMONT, IL 60018

09-33-300-009-0000 NCB DEVELOPMENT XXVIII 6111 N RIVER RD #4 ROSEMONT, IL 60018

09-33-301-012-0000 EXEMPT

09-33-305-024-0000 CITY OF DES PLAINES 1420 MINER ST DES PLAINES, IL 60016

09-32-211-001-0000 EXEMPT 09-33-108-012-0000 CAFE LA CAVE 2777 S MANHEIM RD DES PLAINES, IL 60018

09-33-108-022-0000 CAFE LA CAVE RS JS GAR 2777 S MANNHEIM RD DES PLAINES, IL 60018

09-33-109-062-0000 RAY MARIA BAHAMON 2725 GRECO LANE DES PLAINES, IL 60018

09-33-300-001-0000 NCB DEVELOPMENT XXVIII 6111 N RIVER RD #4 ROSEMONT, IL 60018

09-33-300-004-0000 NCB DEVELOPMENT XXVIII 6111 N RIVER RD #4 ROSEMONT, IL 60018

09-33-300-007-0000 NCB DEVELOPMENT XXVIII 6111 N RIVER RD #4 ROSEMONT, IL 60018

09-33-301-008-0000 NCB DEVELOPMENT XXVIII 6111 N RIVER RD #4 ROSEMONT, IL 60018

09-33-301-014-0000 NCB DEVELOPMENT XXVIII 6111 N RIVER ROAD #4 ROSEMONT, IL 60018

09-33-305-025-0000 CITY OF DES PLAINES 1420 MINER ST DES PLAINES, IL 60016

09-32-211-002-0000 EXEMPT 09-32-211-008-0000 EXEMPT 09-32-210-010-0000 EXEMPT OHARE FIELD 09-32-210-017-0000 EXEMPT OHARE FIELD



lect Which Label Type You Wish To Print and Click the Create Labels Button

Search Criteria: Find pins 09322030050000 -- 09322030059999 ,09322050140000 -- 09322050149999 ,09322060070000 --09322060079999 ,09322060120000 -- 09322060149999 ,09322060160000 -- 09322060179999 ,09322070050000 --09322070059999 ,09322070250000 -- 09322070289999 ,09322070380000 -- 09322070409999 ,09322100100000 --09322100109999 ,09322100170000 -- 09322100179999 ,09322110010000 -- 09322110029999 ,09322110040000 --09322110099999 ,09322120010000 -- 09322120049999 ,09322120150000 -- 09322120159999 ,09324010180000 --09324010199999 ,09331080080000 -- 09331080149999 ,09331080220000 -- 09331080249999 ,09331090620000 --09331090639999 ,09331100340000 -- 09331100349999 ,09333000010000 -- 09333000099999 ,09333010080000 --09333010149999 ,09333050240000 -- 09333050259999 ,09333050270000 -- 09333050279999

Fo	und : 56			
1)	RealInfo LLC Zoning Search 09-32-203-005-0000	Owner Name: Site Address: Tax Payer Name: Tax Payer Address : Telephone #: Sale Amount: Document #:	6810 N MAN HOTEL MAN 6810 MANN N/A \$2,575,000	I BLACKSTONE CORP,SHERATON BLACKSTON CORP INHEIM RD ROSEMONT IL , NNHEIM CHGO LL IHEIM RD ROSEMONT IL 60018 Sale Date: 2/11/1982 DEED OF SALE
2)	RealInfo LLC Zoning Search 09-32-205-014-0000	Owner Name: Site Address: Tax Payer Name: Tax Payer Address Telephone #: Sale Amount: Document #:	N/A	Sale Date:
3)	Realinfo LLC Zoning Search 09-32-206-007-0000	Owner Name: Site Address: Tax Payer Name: Tax Payer Address Telephone #: Sale Amount: Document #:	N/A	Sale Date:
4)	RealInfo LLC Zoning Search 09-32-206-012-0000	Owner Name: Site Address: Tax Payer Name: Tax Payer Address Telephone #: Sale Amount: Document #:	N/A	Sale Date:
5)		Owner Name:		

	RealInfo LLC Zoning Search 09-32-206-013-0000	Site Address: Tax Payer Name: Tax Payer Address : Telephone #: Sale Amount: Document #:	IL, 0 N/A N/A Sale Date:
6)	RealInfo LLC Zoning Search 09-32-206-014-0000	Owner Name: Site Address: Tax Payer Name: Tax Payer Address : Telephone #: Sale Amount: Document #:	IL, 0 N/A N/A Sale Date:
7)	RealInfo LLC Zoning Search 09-32-206-016-0000	Owner Name: Site Address: Tax Payer Name: Tax Payer Address : Telephone #: Sale Amount: Document #:	GREATER CAPITAL CORP (UND 37.4% INT), 6810 N MANNHEIM RD ROSEMO IL , N/A N/A Sale Date: 1/15/1986 86020594 - QUIT CLAIM DEED
8)	RealInfo LLC Zoning Search 09-32-206-017-0000	Owner Name: Site Address: Tax Payer Name: Tax Payer Address : Telephone #: Sale Amount: Document #:	HOTEL MANNHEIM CHICAGO LLC, 6810 N MANNHEIM RD ROSEMONT IL 60018, TAXPAYER OF 6810 MANNHEIM RD ROSEMONT IL 60018 N/A \$5,080,000 Sale Date: 9/12/2012 1225601094 - SPECIAL WARRANTY DEED
9)	RealInfo LLC Zoning Search 09-32-207-005-0000	Owner Name: Site Address: Tax Payer Name: Tax Payer Address : Telephone #: Sale Amount: Document #:	IL, 0 N/A N/A Sale Date:
10)	RealInfo LLC Zoning Search 09-32-207-025-0000	Owner Name: Site Address: Tax Payer Name: Tax Payer Address : Telephone #: Sale Amount: Document #:	IL, 0 N/A N/A Sale Date:
11)	RealInfo LLC Zoning Search 09-32-207-026-0000	Owner Name: Site Address: Tax Payer Name: Tax Payer Address : Telephone #: Sale Amount: Document #:	THE VILLAGE OF ROSEMONT, IL, N/A N/A Sale Date: 9/30/1974 22862221 - WARRANTY DEED
12)	RealInfo LLC Zoning Search 09-32-207-027-0000	Owner Name: Site Address: Tax Payer Name: Tax Payer Address : Telephone #: Sale Amount: Document #:	IL, 0 N/A N/A Sale Date:
13)	Realinfo LLC Zoning Search 09-32-207-028-0000	Owner Name: Site Address: Tax Payer Name: Tax Payer Address : Telephone #: Sale Amount: Document #:	IL, PEACOCK OIL CO 115 GAYLORD ST ELK GROVE VL IL 60007 N/A N/A Sale Date:
14)	RealInfo LLC Zoning Search 09-32-207-038-000	Owner Name: Site Address: Tax Payer Name: Tax Payer Address : Telephone #: Sale Amount:	IL , 0 N/A N/A Sale Date:

		Document #:	•
15)	RealInfo LLC Zoning Search 09-32-207-039-0000	Owner Name: Site Address: Tax Payer Name: Tax Payer Address : Telephone #: Sale Amount: Document #:	IL, 0 N/A N/A Sale Date:
6)	RealInfo LLC Zoning Search 09-32-207-040-0000	Owner Name: Site Address: Tax Payer Name: Tax Payer Address : Telephone #: Sale Amount: Document #:	IL, 0 N/A N/A Sale Date:
17)	RealInfo LLC Zoning Search 09-32-211-004-0000	Owner Name: Site Address: Tax Payer Name: Tax Payer Address : Telephone #: Sale Amount: Document #:	HL, 0 N/A N/A Sale Date:
8)	Realinfo LLC Zoning Search 09-32-211-005-0000	Owner Name: Site Address: Tax Payer Name: Tax Payer Address : Telephone #: Sale Amount: Document #:	IL, 0 N/A N/A Sale Date;
9)	Realinfo LLC Zoning Search 09-32-211-006-0000	Owner Name: Site Address: Tax Payer Name: Tax Payer Address : Telephone #: Sale Amount: Document #:	FIRST BK OF OAK PARK UTA DTD NOV/00/74, IL, N/A N/A Sale Date: 1/30/1975 22981232 - DEED IN TRUST
20)	RealInfo LLC Zoning Search 09-32-211-007-0000	Owner Name: Site Address: Tax Payer Name: Tax Payer Address : Telephone #: Sale Amount: Document #:	IL, 0 N/A N/A Sale Date:
21)	RealInfo LLC Zoning Search 09-32-211-009-0000	Owner Name: Site Address: Tax Payer Name: Tax Payer Address : Telephone #: Sale Amount: Document #:	ROSEMONT O'HARE HOTEL PROPERTIES LLC, 6600 N MANNHEIM RD ROSEMONT IL 60018, DEVELOPMENT RESOURCES 333 N DESPLAINES ST CHICAGO IL 60661 N/A N/A Sale Date: 6/15/2005 516632036 - QUIT CLAIM DEED
22)	RealInfo LLC Zoning Search 09-32-212-001-0000	Owner Name: Site Address: Tax Payer Name: Tax Payer Address : Telephone #: Sale Amount: Document #:	IL, 0 N/A N/A Sale Date: -
23)	Realinfo LLC Zoning Search 09-32-212-002-0000	Owner Name: Site Address: Tax Payer Name: Tax Payer Address : Telephone #: Sale Amount: Document #:	IL, 0 N/A N/A Sale Date:
24)		Owner Name: Site Address: Tax Payer Name:	IL,

	RealInfo LLC Zoning Search 09-32-212-003-0000	Tax Payer Address : Telephone #: Sale Amount: Document #:	0 N/A N/A Sale Date:
25)	RealInfo LLC Zoning Search 09-32-212-004-0000	Owner Name: Site Address: Tax Payer Name: Tax Payer Address Telephone #: Sale Amount: Document #:	IL , 0 N/A N/A Sale Date:
26)	RealInfo LLC Zoning Search 09-32-212-015-0000	Owner Name: Site Address: Tax Payer Name: Tax Payer Address : Telephone #: Sale Amount: Document #:	SHERATON BLACKSTONE CORP, SHERATON BLACKSTON CORP 6810 N MANNHEIM RD ROSEMONT IL 60018, TAXPAYER OF 6810 MANNHEIM ROAD ROSEMONT IL 60018 N/A \$2,575,000 Sale Date: 2/11/1982 26142384 - DEED OF SALE
27)	RealInfo LLC Zoning Search 09-32-401-018-0000	Owner Name: Site Address; Tax Payer Name: Tax Payer Address Telephone #: Sale Amount: Document #:	ROSEMONT O'HARE HOTEL 333 NORTH DESPLAINES S CHICAGO IL 60661 N/A Sale Date:
28)	RealInfo LLC Zoning Search 09-32-401-019-0000	Owner Name: Site Address: Tax Payer Name: Tax Payer Address Telephone #: Sale Amount: Document #:	ROSEMONT O'HARE HOTEL 333 NORTH DESPLAINES S CHICAGO IL 60661 N/A Sale Date:
29)	RealInfo LLC Zoning Search 09-33-108-008-0000	Owner Name: Site Address: Tax Payer Name: Tax Payer Address Telephone #: Sale Amount: Document #:	DES PLAINES CAR WASH MANAGEMENT LLC, 2711 S MANNHEIM RD DES PLAINES IL 60018, JOHN IMREIBE 2711 MANNHEIM RD DES PLAINES IL 60018 N/A N/A Sale Date: 1/27/2011 1102718045 - QUIT CLAIM DEED
30)	Realinfo LLC Zoning Search 09-33-108-009-0000	Owner Name: Site Address: Tax Payer Name: Tax Payer Address Telephone #: Sale Amount: Document #:	DES PLAINES CAR WASH MANAGEMENT LLC, 2711 S MANNHEIM RD DES PLAINES IL 60018, JOHN IMREIBE 2711 MANNHEIM RD DES PLAINES IL 60018 N/A N/A Sale Date: 1/27/2011 1102718045 - QUIT CLAIM DEED
31)	RealInfo LLC Zoning Search 09-33-108-010-0000	Owner Name: Site Address: Tax Payer Name: Tax Payer Address Telephone #: Sale Amount: Document #:	DES PLAINES CAR WASH MANAGEMENT LLC, 2711 S MANNHEIM RD DES PLAINES IL 60018, JOHN IMREIBE : 2711 MANNHEIM RD DES PLAINES IL 60018 N/A N/A Sale Date: 1/27/2011 1102718045 - QUIT CLAIM DEED
32)	RealInfo LLC Zoning Search 09-33-108-011-0000	Owner Name: Site Address: Tax Payer Name: Tax Payer Address Telephone #: Sale Amount: Document #:	DES PLAINES CAR WASH MANAGEMENT LLC, 2711 S MANNHEIM RD DES PLAINES IL 60018, JOHN IMREIBE : 2711 MANNHEIM RD DES PLAINES IL 60018 N/A N/A Sale Date: 1/27/2011 1102718045 - QUIT CLAIM DEED
33)	RealInfo LLC Zoning Search	Owner Name: Site Address: Tax Payer Name: Tax Payer Address Telephone #:	BEVERLY TRUST CO TR#74-2535 DTD DEC/27/96, 2733 N MANNHEIM RD DES PLAINES IL , CAFE LA CAVE : 2777 S MANHEIM RD DES PLAINES IL 60018 N/A

	09-33-108-012-0000	Sale Amount: Document #:	N/A Sale Date: 1/8/1997 97016606 - DEED OF SALE	
34)	RealInfo LLC Zoning Search 09-33-108-013-0000	Owner Name: Site Address: Tax Payer Name: Tax Payer Address : Telephone #: Sale Amount: Document #:	BEVERLY TRUST CO TR#74-2535 DTD DEC/27/96, 2733 N MANNHEIM RD DES PLAINES IL, CAFE LA CAVE 2777 S MANHEIM RD DES PLAINES IL 60018 N/A N/A Sale Date: 1/8/1997 97016606 - DEED OF SALE	
35)	RealInfo LLC Zoning Search 09-33-108-014-0000	Owner Name: Site Address: Tax Payer Name: Tax Payer Address : Telephone #: Sale Amount: Document #:	BEVERLY TRUST CO TR#74-2535 DTD DEC/27/96, 2733 N MANNHEIM RD DES PLAINES IL, CAFE LA CAVE 2777 S MANHEIM RD DES PLAINES IL 60018 N/A N/A Sale Date: 1/8/1997 97016606 - DEED OF SALE	
36)	RealInfo LLC Zoning Search 09-33-108-022-0000	Owner Name: Site Address: Tax Payer Name: Tax Payer Address : Telephone #: Sale Amount: Document #:	BEVERLY TRUST CO TR#74-2535 DTD DEC/27/96, 2777 N MANNHEIM RD DES PLAINES IL 60018, CAFE LA CAVE RS JS GAR 2777 S MANNHEIM RD DES PLAINES IL 60018 N/A N/A Sale Date: 1/8/1997 97016607 - DEED IN TRUST	
37)	RealInfo LLC Zoning Search 09-33-108-023-0000	Owner Name: Site Address: Tax Payer Name: Tax Payer Address : Telephone #: Sale Amount: Document #:	BEVERLY TRUST CO TR#74-2535 DTD DEC/27/96, 2777 N MANNHEIM RD DES PLAINES IL 60018, CAFE LA CAVE RE JS GAR 2777 S MANNHEIM RD DES PLAINES IL 60018 N/A N/A Sale Date: 1/8/1997 97016607 - DEED IN TRUST	
38)	RealInfo LLC Zoning Search 09-33-108-024-0000	Owner Name: Site Address: Tax Payer Name: Tax Payer Address : Telephone #: Sale Amount: Document #:	2655 AC LLC, 2655-95 S MANNHEIM RD DES PLAINES IL 60018, 2655 AC LLC 15941 S HARLEM AVE 108 TINLEY PARK IL 60477 N/A \$4,058,500 Sale Date: 5/1/2017 1712139154 - SPECIAL WARRANTY DEED	
39)	RealInfo LLC Zoning Search 09-33-109-062-0000	Owner Name: Site Address: Tax Payer Name: Tax Payer Address : Telephone #: Sale Amount: Document #:	BAHAMON MARIA G,BAHAMON RAY 2725 GRECO LN DES PLAINES IL 60018, RAY MARIA BAHAMON 2725 GRECO LANE DES PLAINES IL 60018 N/A N/A Sale Date: 9/20/1989 89443511 - WARRANTY DEED	
40)	RealInfo LLC Zoning Search 09-33-109-063-0000	Owner Name: Site Address: Tax Payer Name: Tax Payer Address : Telephone #: Sale Amount: Document #:	POONSAPAYA ARUCH, 1666 FARWELL AV DES PLAINES IL 60018, ARUCH POONSAPAYA 1666 FARWELL AVE DES PLAINES IL 60018 N/A \$210,000 Sale Date: 4/8/2011 1109849015 - WARRANTY DEED	
41)	RealInfo LLC Zoning Search 09-33-110-034-0000	Site Address: 1 Tax Payer Name: C Tax Payer Address 1 : Telephone #: N Sale Amount: N	CHICAGO TITLE LAND TRUST COMPANY, TRUST NUMBER 8002381617 665 FARWELL AV DES PLAINES IL 60018, CTLTC 8002381617 665 FARWELL AVE DES PLAINES IL 60018 I/A I/A Sale Date: 8/29/2019 924106028 - DEED IN TRUST	
42)	RealInfo LLC Zoning Search 09-33-300-001-0000	Owner Name: Site Address: Tax Payer Name: Tax Payer Address : Telephone #: Sale Amount: Document #:	LA QUINTA PROPERTIES INC, 2811 N MANNHEIM RD DES PLAINES IL 60018, NCB DEVELOPMENT XXVIII 6111 N RIVER RD #4 ROSEMONT IL 60018 N/A \$434,500 Sale Date: 1/2/2003 30004840 - DEED OF SALE	
		Owner Name:		

43)	RealInfo LLC Zoning Search 09-33-300-002-0000	Site Address: Tax Payer Name: Tax Payer Address : Telephone #: Sale Amount: Document #:	2811 W MANNHEIM DR DES PLAIENS IL , NCB DEVELOPMENT XXVIII 6111 N RIVER RD #4 ROSEMONT IL 60018 N/A N/A Sale Date:	
44)	RealInfo LLC Zoning Search 09-33-300-003-0000	Owner Name: Site Address; Tax Payer Name: Tax Payer Address : Telephone #: Sale Amount: Document #:	4721 W LAKE ST MELROSE PARK IL , NCB DEVELOPMENT XXVIII 6111 N RIVER RD #4 ROSEMONT IL 60018 N/A N/A Sale Date:	
45)	RealInfo LLC Zoning Search 09-33-300-004-0000	Owner Name: Site Address: Tax Payer Name: Tax Payer Address : Telephone #: Sale Amount: Document #:	IMAGE DES PLAINES LLC, 2811 N MANNHEIN RD DES PLAINES IL, NCB DEVELOPMENT XXVIII 6111 N RIVER RD #4 ROSEMONT IL 60018 N/A \$500,000 Sale Date: 1/8/2019 1900822021 - SPECIAL WARRANTY DEED	
46)	RealInfo LLC Zoning Search 09-33-300-005-0000	Owner Name: Site Address: Tax Payer Name: Tax Payer Address : Telephone #: Sale Amount: Document #:	IMAGE DES PLAINES LLC, 2811 MANNHEIN RD DES PLAINES IL, NCB DEVELOPMENT XXVIII 6111 N RIVER RD #4 ROSEMONT IL 60018 N/A \$500,000 Sale Date: 1/8/2019 1900822021 - SPECIAL WARRANTY DEED	
47)	RealInfo LLC Zoning Search 09-33-300-006-0000	Owner Name: Site Address: Tax Payer Name: Tax Payer Address : Telephone #: Sale Amount: Document #:	LA QUINTA PROPERTIES INC, 2811 N MANNHEIM RD DES PLAINES IL 60018, NCB DEVELOPMENT XXVIII 6111 N RIVER RD #4 ROSEMONT IL 60018 N/A \$434,500 Sale Date: 1/2/2003 30004840 - DEED OF SALE	
48)	RealInfo LLC Zoning Search 09-33-300-007-0000	Owner Name: Site Address: Tax Payer Name: Tax Payer Address : Telephone #: Sale Amount: Document #:	4721 W LAKE ST MELROSE PARK IL , NCB DEVELOPMENT XXVIII 6111 N RIVER RD #4 ROSEMONT IL 60018 N/A N/A Sale Date:	
49)	RealInfo LLC Zoning Search 09-33-300-008-0000	Owner Name: Site Address: Tax Payer Name: Tax Payer Address : Telephone #: Sale Amount: Document #:	PROMINENCE DES PLAINES LLC, 2811 MANNHEIN RD DES PLAINES IL, NCB DEVELOPMENT XXVIII 6111 N RIVER RD #4 ROSEMONT IL 60018 N/A \$2,050,000 Sale Date: 1/3/2019 1900313033 - SPECIAL WARRANTY DEED	
50)	RealInfo LLC Zoning Search 09-33-300-009-0000	Owner Name: Site Address: Tax Payer Name: Tax Payer Address ; Telephone #: Sale Amount: Document #:	PROMINENCE DES PLAINES LLC, 2811 MANNHEIN RD DES PLAINES IL, NCB DEVELOPMENT XXVIII 6111 N RIVER RD #4 ROSEMONT IL 60018 N/A \$2,050,000 Sale Date: 1/3/2019 1900313033 - SPECIAL WARRANTY DEED	
51)	RealInfo LLC Zoning Search 09-33-301-008-0000	Owner Name: Site Address: Tax Payer Name: Tax Payer Address : Telephone #: Sale Amount: Document #:	PROMINENCE DES PLAINES LLC, 2811 MANNHEIN RD DES PLAINES IL, NCB DEVELOPMENT XXVIII 6111 N RIVER RD #4 ROSEMONT IL 60018 N/A \$2,050,000 Sale Date: 1/3/2019 1900313033 - SPECIAL WARRANTY DEED	
52)	RealInfo LLC Zoning Search 09-33-301-011-0000	Owner Name: Site Address: Tax Payer Name: Tax Payer Address : Telephone #: Sale Amount:	2845 MANNHEIM RD DES PLAINES IL , 0 N/A N/A Sale Date:	

		Document #:	
53)	RealInfo LLC Zoning Search 09-33-301-012-0000	Owner Name: Site Address: Tax Payer Name: Tax Payer Address : Telephone #: Sale Amount: Document #:	IL , N/A N/A Sale Date:
54)	RealInfo LLC Zoning Search 09-33-301-014-0000	Site Address: Tax Payer Name: Tax Payer Address : Telephone #: Sale Amount:	LA QUINTA PROPERTIES INC, S/SE CRNR PRATT AV & ORCHARD PL DES PLAINES IL 60018, NCB DEVELOPMENT XXVIII 6111 N RIVER ROAD #4 ROSEMONT IL 60018 N/A \$681,500 Sale Date: 1/2/2003 30004842 - DEED OF SALE
55)	RealInfo LLC Zoning Search 09-33-305-024-0000	Owner Name: Site Address: Tax Payer Name: Tax Payer Address : Telephone #: Sale Amount: Document #:	IL, CITY OF DES PLAINES 1420 MINER ST DES PLAINES IL 60016 N/A Sale Date:
56)	RealInfo LLC Zoning Search 09-33-305-025-0000	Owner Name: Site Address: Tax Payer Name: Tax Payer Address : Telephone #: Sale Amount: Document #:	IL, CITY OF DES PLAINES 1420 MINER ST DES PLAINES IL 60016 N/A Sale Date:

NOTICE OF PETITION

Dear Property Owner

Hotel Mannheim Group located at 6810 Mannheim Road in the City of Rosemont, is proposing a Variance from the MWRD's detention and retention requirements at 6810 Mannheim Road in the Village of Rosemont.

The Variance is being requested so that the existing, vacant hotel on location can be remodeled into a new La Quinta Hotel and seeking Variance to use existing drainage on site. There will be no new and no additional plumbing capacities added to the site and thus no disruption to the current drainage schematic.

The total contiguous ownership is 8.39 acres and the proposed development will disturb approximately 2.0 acres. The proposed development will include demolition of two existing buildings, hotel pool and patio area. The redevelopment of the site will include reconfiguring of the parking lot with associated storm sewer improvements and two new porte-cochere entry ways for the hotel facility. New development area has a footprint of 2.0 acres.

Copies of the full Petition of Variance may be obtained by contacting Hotel Mannheim Group representative, Aberdeen Construction via phone at 773-930-4150.

Upon request, any and all documents concerning this Petition for Variance will be made available for inspection at the Development location noted above.

Any person may submit written comments regarding this Petition for Variance to the Clerk of the MWRDGC within twenty-one (21) calendar days of this publication.

Comments should be sent to:

Metropolitan Water Reclamation District of Greater Chicago Clerk of the District 100 East Erie Street Chicago, IL 606011

Hotel Mannheim Group

NOTICE OF PETITION

Hotel Mannheim Group located at 6810 Mannheim Road in the City of Rosemont, is proposing a Variance for relief from the MWRD's detention and retention requirements at 6810 Mannheim Road in the Village of Rosemont.

The total contiguous ownership is 8.39 acres and the proposed development will disturb approximately 2.0 acres. The proposed development will include demolition of two existing buildings, hotel pool and patio area. The redevelopment of the site will include reconfiguring of the parking lot with associated storm sewer improvements and two new porte-cochere entry ways for the hotel facility. New development area has a footprint of 2.0 acres.

There will be no new and no additional plumbing capacities added to the site and thus no disruption to the current drainage schematic.

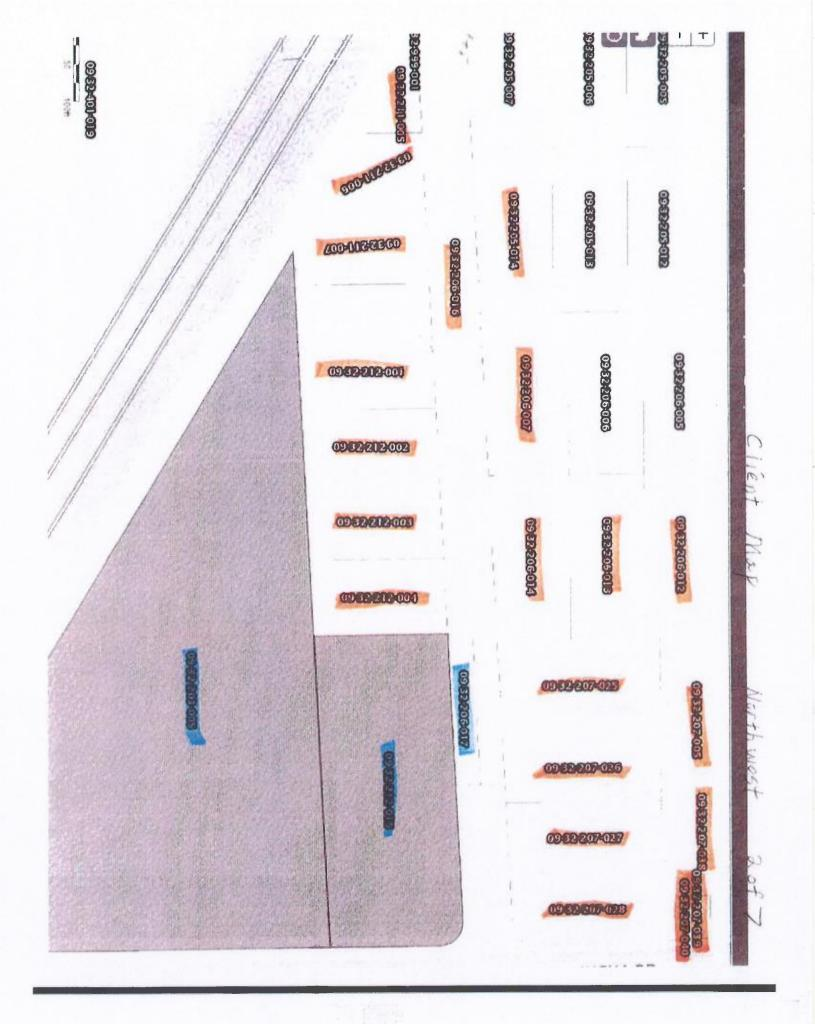
Any person may submit written comments regarding this Petition for Variance to the Clerk of the MWRDGC within twenty-one (21) calendar days of this publication.

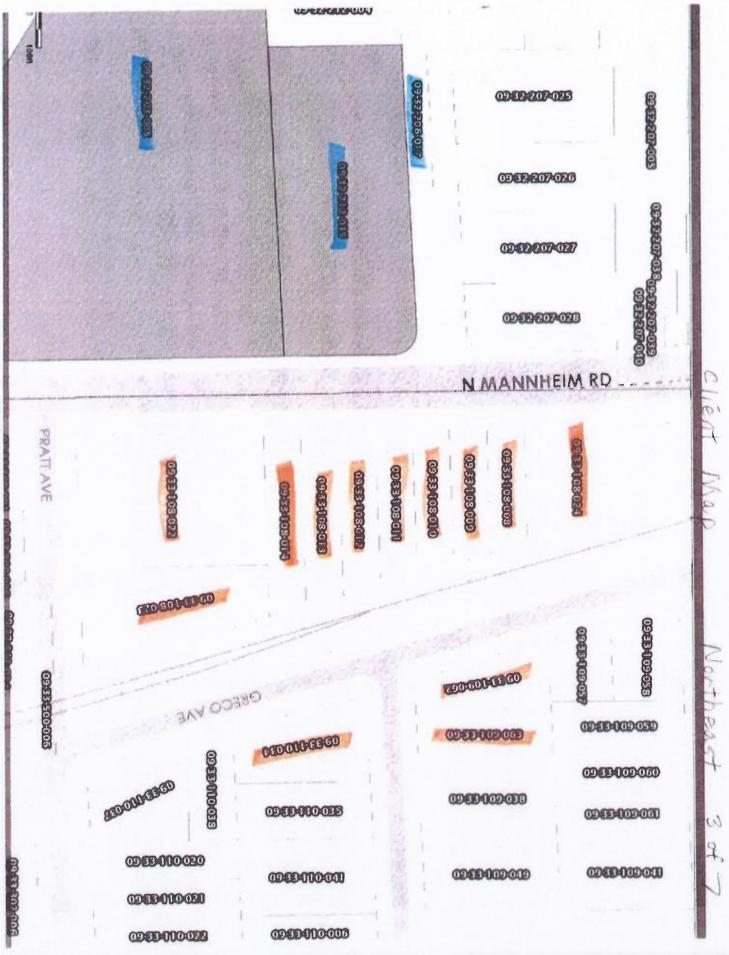
Comments should be sent to:

Metropolitan Water Reclamation District of Greater Chicago Clerk of the District 100 East Erie Street Chicago, IL 606011


Hotel Mannheim Group,

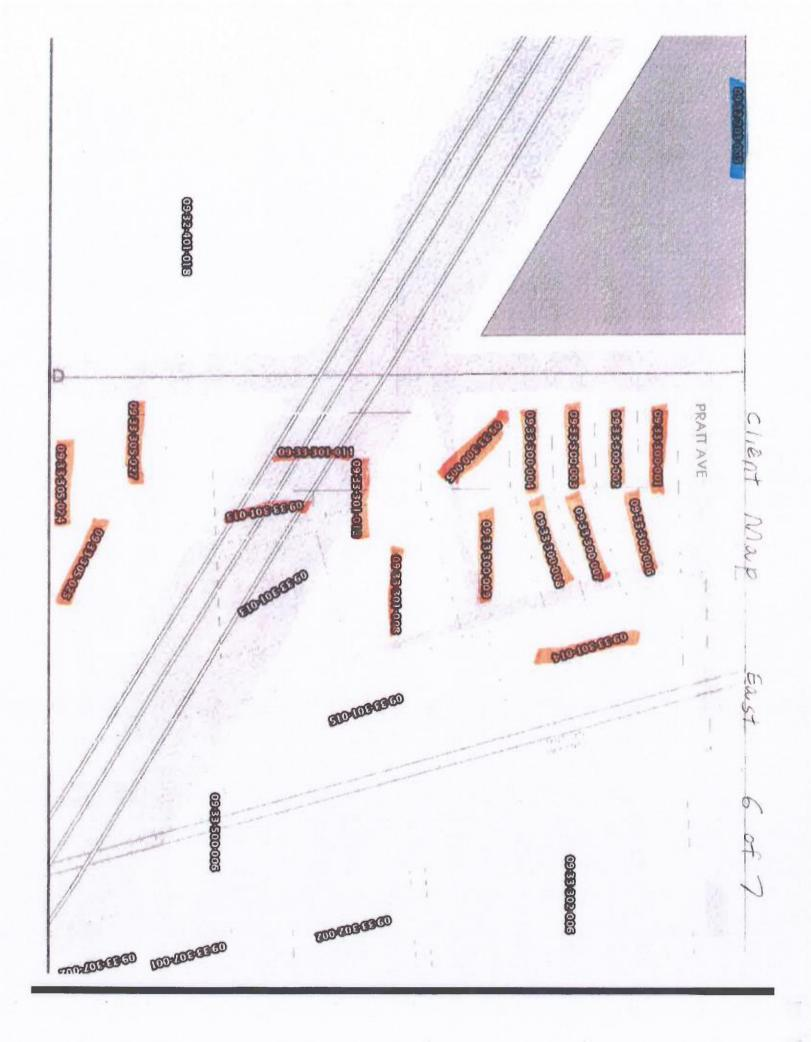


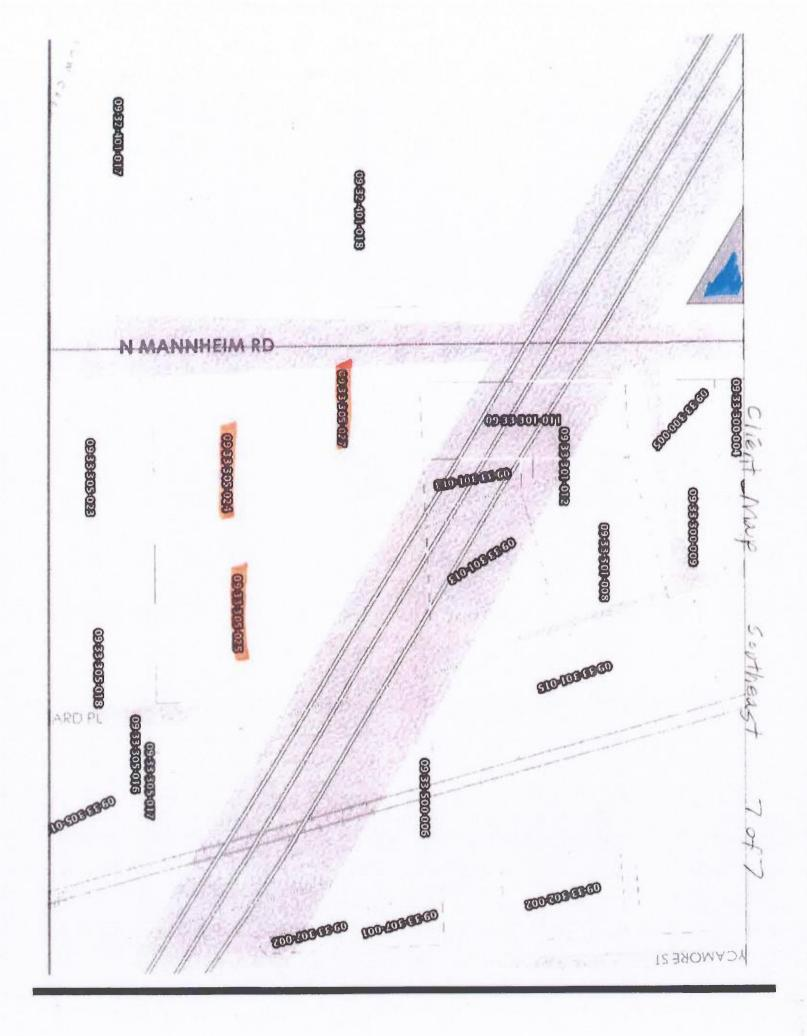












8/11/2020

Brett Duffy, P.E. SPACECO, Inc. 9575 W. Higgins Road, Suite 700 Rosemont, Illinois 60018 Email: bduffy@spacecoinc.com

Dear Mr. Duffy:

Subject: WMO Permit Application No.: 20-172 Review Letter No.: 1 Name of Project: 6810 Mannheim Road Development Municipality: Rosemont

Review of the subject application, drawings, and supporting documentation has been completed. The items listed below must be addressed prior to issuance of a permit.

General Comments:

- 1. Per your email on July 24, 2020, the applicant intends to file for a variance. At this time, the MWRD Engineering Department is not aware of a request for a variance being filed by the applicant with the Clerk of the District. Please refer to Article 11 of the WMO for more information if the applicant intends to seek a variance.
- 2. This project is subject to the stormwater requirements of the WMO. Provide a stormwater management report with narratives and supporting calculations with how the runoff, volume control, and detention requirements will be met.
- 3. Additional fees are required for detention review and the recordation deposit. Submit an updated fee payment voucher and check for the remaining fees.

Permit Application:

- 4. Page 1: Check the boxes for Schedule D, Schedule R, and Exhibit R. Submit completed versions of each. Uncheck the box for Schedule K as it is not required.
- 5. Schedule P: Items 1.C and 1.D should address volume control protection. Item 2.A should address Entrance/Exit Control.

Plans:

- 6. Sheet 1: Provide a drainage certification on the cover sheet that indicates that the adjacent properties will not be negatively impacted as a result of the project.
- 7. Sheet 2: Revise General Note 4 or mark the plans "For Construction".

- 8. Sheet 9: Some storm sewers are proposed with less than 1 foot of cover over the top of the pipe. Please verify if the cover is sufficient.
- 9. Sheet 9: Catch Basins CB-102 and CB-104 are shown with a siphon. Please verify if positive drainage can be provided by revising the invert elevations/sewer slopes. Otherwise, provide a detail of the proposed siphons.
- 10. Sheet 13: Provide an identifier for the IP in the symbol legend. Show the construction entrance/exit control.
- 11. Provide the MWRD General Notes as part of the plan set.
- 12. Provide a storm sewer routing map as part of the plan set which delineates owners of all storm sewers from the project to the waterway.
- 13. Provide a drainage exhibit as part of the plan set which is a representation of the information listed on Schedule D.

Please revise the permit application, plans, and supporting documentation accordingly, submit two (2) copies of the revised permit application pages, two (2) complete sets of revised plans, and a written response addressing each of the above items within 30 days. Permit applications will not be kept open indefinitely. The permit application may be canceled by the District if a resubmittal has not been received within 90 days, following the first review letter (WMO \$1401.3.B). In addition, the permit application may be canceled by the District if meaningful compliance progress is not made within 180 days following the first review letter.

If there are any questions, please email me at cunicom@mwrd.org.

Respectfully, Michael Curico

Michael Cunico, P.E. Associate Civil Engineer



9575 W. Higgins Road, Suite700, Rosemont, Illinois 60018 Phone: (847) 696-4060 Fax: (847) 696-4065

October 9, 2020

Michael Cunico, P.E. Metropolitan Water Reclamation District of Greater Chicago Local Sewer Systems Section 111 East Erie Street, Sixth Floor Chicago, IL 60611

RE: MWRD PERMIT NO.: 20-172 6810 MANNHEIM ROAD DEVELOPMENT VILLAGE OF ROSEMONT COOK COUNTY, ILLINOIS SPACECO PROJECT NO: 8055.04

Dear Mr. Cunico:

On behalf of our Client, we are submitting the revised documents for the MWRDGC Sewerage System Permit for the proposed site improvement plans for the proposed 6810 Mannheim Road development located in the Village of Rosemont, Illinois. Enclosed for your review and comment are:

Enclosed for your review and comment are:

- 1. Two (2) copies of the revised MWRD Permit Application Sheets including Schedule P
- Two (2) sets of the Site Improvement Plans for 6810 Mannheim Road Development signed and sealed dated June 8, 2020, last revised October 9, 2020
- 3. Two (2) copies of the revised Stormwater Management Report dated October 2020

Attached are our responses to your review comments dated August 11, 2020.

Sincerely,

SPACECO, Inc.

Brett Duffy, P.E. Principal

CC: John Li, Eric Chang – Hotel Mannheim Chicago, LLC Daniel Lynch, Mark Wrzeszcz - CBBEL Matt Murphy, Joe Lewis – SPACECO, Inc. N:\Projects\8055.04\PERMITS\MWRD\8055.04-LTR-MWRDGC-CR-2020-1009.doc

GENERAL COMMENTS:

- **COMMENT 1:** Per your email on July 24, 2020, the applicant intends to file for a variance. At this time, the MWRD Engineering Department is not aware of a request for a variance being filed by the applicant with the Clerk of the District. Please refer to Article 11 of the WMO for more information if the applicant intends to seek a variance.
- RESPONSE 1: Comment noted. The applicant is requesting a variance for relief from the MWRD's detention and retention requirements. The request will be submitted under separate cover.
- **COMMENT 2:** This project is subject to the stormwater requirements of the WMO. Provide a stormwater management report with narratives and supporting calculations with how the runoff, volume control, and detention requirements will be met.
- RESPONSE 2: Comment noted. The applicant is requesting a variance for relief from the MWRD's detention and retention requirements. The request will be submitted under separate cover.
- **COMMENT 3:** Additional fees are required for detention review and the recordation deposit. Submit an updated fee payment voucher and check for the remaining fees.
- RESPONSE 3: Comment noted. The applicant is requesting a variance for relief from the MWRD's detention and retention requirements. The request will be submitted under separate cover.

PERMIT APPLICATION:

- **COMMENT 4:** Page 1: Check the boxes for Schedule D, Schedule R, and Exhibit R. Submit completed versions of each. Uncheck the box for Schedule K as it is not required.
- RESPONSE 4: Comment noted. The applicant is requesting a variance for relief from the MWRD's detention and retention requirements. The request will be submitted under separate cover. The box has been unchecked for Schedule K on the permit application's cover sheet.
- **COMMENT 5:** Schedule P: Items 1.C and 1.D should address volume control protection. Item 2.A should address Entrance/Exit Control.

RESPONSE 5: Comment noted. The applicant is requesting a variance for relief from the MWRD's detention and retention requirements. The request will be submitted under separate cover. Schedule P, Items 1.C and 1.D have been left unchecked and NA per the variance request above. Schedule P, Item 2.A, Entrance/Exit Control, has been checked and the stabilized entrance is shown at the south entrance of the site with the applicable Notes. A concrete washout is located at the south side of the site near the parking lot improvements with the applicable notes.

PLANS:

- **COMMENT 6:** Sheet 1: Provide a drainage certification on the cover sheet that indicates that the adjacent properties will not be negatively impacted as a result of the project.
- RESPONSE 6: A Drainage Certificate has been included on Sheet C1 (Cover Sheet)
- **COMMENT 7:** Sheet 2: Revise General Note 4 or mark the plans "For Construction".
- RESPONSE 7: Sheet 2, General Note 4 has been revised to exclude the statement, "NO PLAN SHALL BE USED FOR CONSTRUCTION UNLESS SPECIFICALLY MARKED "FOR CONSTRUCTION"."
- **COMMENT 8:** Sheet 9: Some storm sewers are proposed with less than 1 foot of cover over the top of the pipe. Please verify if the cover is sufficient.
- RESPONSE 8: All storm sewer proposed to be 10-inch pipe has been revised to 10-inch DIP. The minimum cover over the 10-inch DIP pipe is 0.8725-feet (10.5-inches) which is sufficient cover over DIP. Catch basins that have less than 2-feet of cover over the pipe have been revised from a Type A catch basin to a Type C catch basin allowing for a frame on structure. The structures revised include CB-204 and CB-208.
- **COMMENT 9:** Sheet 9: Catch Basins CB-102 and CB-104 are shown with a siphon. Please verify if positive drainage can be provided by revising the invert elevations/sewer slopes. Otherwise, provide a detail of the proposed siphons.
- RESPONSE 9: The upstream invert of the existing sanitary sewer is inconclusive currently and the proposed crossing location and elevation is approximate. The contractor will need to expose the existing sanitary sewer and confirm location and elevation. After verification the siphon will remain or be revised as necessary. Increasing slope will create cover

issues upstream and reducing the slope will not provide the necessary clearance for the crossing. A siphon detail has been added to Sheet UT1

- **COMMENT 10:** Sheet 13: Provide an identifier for the IP in the symbol legend. Show the construction entrance/exit control.
- RESPONSE 10: The IP identifier has been added to the Symbol Legend on Sheet SE3 and delineates a catch-all/inlet protection. The construction entrance/exit control will be up to the means and methods of the contractor. The contractor shall utilize the existing accesses as necessary and agreed to with the existing users. Notes were added to Sheet SE3 and include the note "...Contractor shall clean parking lot and existing roadway as necessary throughout construction."

COMMENT 11: Provide the MWRD General Notes as part of the plan set.

- RESPONSE 11: The MWRD General Notes have been included in the plan set as Sheet SP2.
- **COMMENT 12:** Provide a storm sewer routing map as part of the plan set which delineates owners of all storm sewers from the project to the waterway.
- RESPONSE 12: The Location Map included on the Cover Sheet has been revised to include the storm sewer routing from the proposed site to the existing waterway. There is a 48-inch and 72-inch existing storm sewer running south on Mannheim Road and discharges to the Willow-Higgins Creek.
- **COMMENT 13:** Provide a drainage exhibit as part of the plan set which is a representation of the information listed on Schedule D.
- RESPONSE 13: Comment noted. The applicant is requesting a variance for relief from the MWRD's detention and retention requirements. The request will be submitted under separate cover.

1 15